Please beware. Steep inclines and drops in this area. Please note that this walk is not suitable for buggies.

POINTS OF INTEREST

Henbury Church

The Church of St Mary the Virgin dates back to 1093, with various rebuilding over the years until extensive refurbishment in 1878. Look out for two notable graves; an obelisk memorial to the Egyptologist Amelia Edwards and coloured head and foot stones of 'Scipio Africanus', a negro slave.

POINTS OF INTEREST

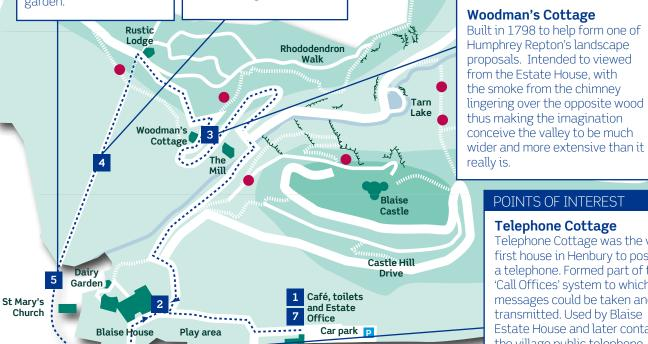
Tunnel

Constructed to keep out of sight, people using the right of way, which passes through the vicarage garden.

POINTS OF INTEREST

The Royals

Area of open grassland which was once grazed and contains a dewpond for the watering of cattle.



Find out about events happening in Blaise Castle by visiting: www.blaisecastleestate.co.uk

miles/1¼ hr. Hard walk

Rhododendron Walk

Kings green Weston walk

Approx. 11/2 miles/ 35 mins. Easy walk

Cherry

Orchards

blue walk

Gorge Walk

Lilly

POINTS OF INTEREST **Telephone Cottage**

Telephone Cottage was the very

first house in Henbury to possess

a telephone. Formed part of the

'Call Offices' system to which

messages could be taken and

transmitted. Used by Blaise Estate House and later contained

the village public telephone.

POINTS OF INTEREST

Potters

Point

Approx. 11/2 miles/ 50 mins. Hard walk

walk

Approx. 11/4 miles/ 40 mins. Easy walk

Castle

Coombe Dingle Car Park





Royals and St Mary's Church walk

route/distance

Approx. 11/4 miles/50 minutes.

Incorporates The Royals and St Mary's Church Yard.

route difficulty

Easy. This walk follows woodland trails, grass paths and surfaced paths. It also follows two sets of stone steps.

points of interest

The Mill, Woodmans Lodge, Rustic Lodge, The Royals, St Mary's Church Yard.



WELCOME TO BLAISE CASTLE ESTATE



Blaise Estate is a Grade II listed historic landscape with recorded human activity dating back 2,000 years. It became a 'pleasure park' to a variety of wealthy private owners and has been influenced through the landscape designer Humphrey Repton. It was purchased by the Corporation of Bristol in 1926 for £20,175.

The Heritage Lottery funded a project to restore this historic landscape and public park – an investment of approx £6.5 million. Visitor facilities including a café, play area and performance space have been introduced whilst the historic nature of the site has been conserved.

These circular guided walks have been developed to provide reassurance and information for those who wish to experience all the estate offers. This includes spectacular views, the castle folly, lakes, scheduled ancient monuments, the 18th Century mansion, unique rock formations and designed landscape features.

Varying in length, all walks will contain relatively steep ascents/descents. Care should be taken on cliff edges and steep slopes.

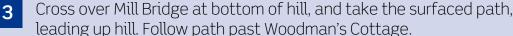


contact us

- www. blaisecastleestate.co.uk
- heritage.estates@bristol.gov.uk
- **2** 0117 963 9174



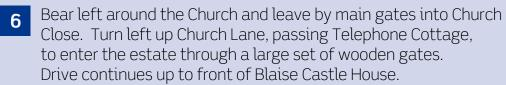
- 1 Start at Blaise Cafe. Walk towards Blaise Castle House, along surfaced path with play area on left hand side.
- At path junction near Blaise house bear right onto path leading slightly down hill. Continue on surfaced path leading down into the gorge with iron railings on left hand side.





Opposite the timber clad building (known as Rustic Lodge) turn left down stone steps. Upon emerging from woodland, follow informal grass path straight ahead through the Royals, leading to the far right hand corner.

Descend steps, cross bridge and continue through tunnel leading up to St Marys church yard.











Why not end your walk at the Cafe with a freshly made coffee and slice of homemade cake. Open daily serving hot and cold snacks, drinks and a large variety of ice cream.

A map of these directions is printed over leaf.